RAFFLES BULLETIN OF ZOOLOGY 63: 401–417 Date of publication: 2 October 2015 http://zoobank.org/urn:lsid:zoobank.org:pub:9648B3CD-ADE3-4F0B-8190-4F3A1CFB822A

٢.

Tropical polychaete community and reef dynamics: insights from a Malayan *Sabellaria* (Annelida: Sabellariidae) reef

Gianluca Polgar*1, Eijiroh Nishi2, Izwandy Idris3, 4 and Christopher J. Glasby5

Abstract. The ecology of tropical sabellariid reefs is scarcely known, and only few records of such systems were reported from Southeast Asia. The present investigation describes the only documented polychaete reef of western Peninsular Malaysia, which has been previously reported on in two other studies. More recent surveys documented dramatic temporal changes of the reef's extension and polychaete community composition. This reef appears to experience different phases of growth and destruction, associated with sediment dynamics, possibly determined by monsoons. In the present study, the extent, temporal dynamics and polychaete species composition of the reef are documented from December 2010 to April 2013. Semi-quantitative sampling of the polychaete community in selected portions of the reef reached its largest extension in December 2010, when *Sabellaria* sp. 1 was the primary builder. The tubiculous *Polydora cavitensis* and *Loimia verrucosa* dominated the reef at different stages of reef development. A total of 26 polychaete species from 12 families were recorded, including errant and associated species. Eight un-described species were found, plus five new records for an area including the South China Sea, the Malacca Straits and the Andaman Sea, and five new records for the Malay Peninsula only. Hypotheses of the reef cycle, the synecological dynamics, and the abiotic factors triggering the ecological succession are also discussed.

Keywords. Sabellariidae, Polychaeta, biogenic reef, ecological succession, intertidal ecology, tidal flat

INTRODUCTION

Polychaete reefs are biogenic structures globally distributed in intertidal and subtidal marine benthic ecosystems (Kirtley, 1994). The reef framework is typically built by a single tube-building species, the primary frame-builder, forming aggregations with areal extensions from a few square metres up to several hectares (Dubois et al., 2002). This framework is also encrusted and strengthened by several secondary frame-builder polychaete species (Scoffin & Garrett, 1974). A polychaete reef affects bottom hydrodynamics, alters sedimentation processes, and has a stabilising effect on sediments (e.g., Van Hoey et al., 2008). Such threedimensional structure offers a variety of habitats and trophic niches to diverse animal associations, including crustaceans, molluscs, echinoderms and other polychaetes (Cusson & Bourget, 1997). For these reasons, primary frame-builders are

© National University of Singapore

ISSN 2345-7600 (electronic) | ISSN 0217-2445 (print)

considered ecosystem engineers. Polychaete reefs also host more diversified communities than adjacent sand-flats, and associated species include fishes and shrimps of commercial importance (Vorberg, 2000).

All polychaete primary frame-builders belong to the families Sabellariidae and Serpulidae (Canalipalpata: Sabellida), which build their tubes by cementing sand grains and shell fragments, or by secreting calcium carbonate, respectively (Bosence, 1979; Naylor & Viles, 2000). Recently, the terebellid *Lanice conchilega* (Pallas, 1766) has also been discussed as a potential reef-building species, although its aggregations cannot fit the current definition of reef (Van Hoey et al., 2008; Callaway et al., 2010).

Sabellariids are filter-feeders usually occurring in the intertidal or shallow subtidal zone, although some species have been found at greater depths, in the mesopelagic (e.g., the genus Bathysabellaria Lechapt & Gruet, 1993; see Lechapt & Kirtley, 1996), bathyal and abyssal zones [e.g., Phalacrostemma elegans, sensu Kirtley, 1994 = Gesaia elegans (Fauvel, 1911)]. Several studies indicated that sabellariids have diverse life histories and ecological niches, and often are stenotopic, stenobathic and endemic (Pohler, 2004). However, although this family includes > 130 valid species (Barrios et al., 2009), ecological studies have been conducted on few representatives, such as Sabellaria alveolata (Linnaeus, 1767), S. spinulosa (Leuckart, 1849), Phragmatopoma californica (Fewkes, 1889), and Idanthyrsus cretus Chamberlin, 1919 (e.g., Pawlik et al., 1991; Holt et al., 1998; Barrios et al., 2009). In the western Pacific and Indian

¹Environmental and Life Sciences Programme, Faculty of Science, Universiti Brunei Darussalam, Jalan Tungku Link, BE 1410, Gadong, Negara Brunei Darussalam; Email: gianluca.polgar@gmail.com (*corresponding author)

²College of Education and Human Sciences, Yokohama National University, Tokiawadai, Hodogaya, Yokohama 240-8501, Japan

³Laboratory of Aquatic Biology and Ecology, Department of Aquaculture, Faculty of Agriculture, Universiti Putra Malaysia, 43400 Serdang, Malaysia

⁴Marine Biology Programme, School of Marine and Environmental Sciences, Universiti Malaysia Terengganu, 21030 Kuala Nerus, Terengganu, Malaysia

⁵Museum and Art Gallery Northern Territory, GPO Box 4646, Darwin NT, Australia

oceans, some *Sabellaria*, *Neosabellaria* and *Idanthyrsus* species have been known to form miniature reefs or intertidal to subtidal belts (Badve, 1996; Pandolfi et al., 1998; Nishi & Kirtley, 1999; Bailey-Brock et al., 2007; Huang et al., 2008; Chen & Dai, 2009; Reuter et al., 2009; Nishi et al., 2010). In particular, ecological knowledge of tropical sabellariid polychaete reefs is considerably fragmentary (e.g., Pohler, 2004; McCarthy et al., 2008).

Dramatic changes in the areal extension of sabellariid reefs have been reported in several studies conducted in temperate regions (e.g., Holt et al., 1998; Frost et al., 2004; Vorberg, 2005). Gruet (1986) subdivided the typical ecological succession of a reef of *Sabellaria alveolata* into four different phases: absence or pre-settlement, settlement or growth, stagnation, and destruction. Each phase is characterised by specific geomorphic structures and ecological dynamics. Described factors driving such changes include temperature fluctuations, changes of sedimentological regimes, and anthropogenic impacts, such as bottom trawling and alterations of the hydrological regime (Hendrick & Foster-Smith, 2006).

Seilacher (1984) described a periodic fluctuation of a sabellariid intertidal reef on the Jeram shore, along the west coast of the Malay Peninsula. A preliminary study of this reef provided a qualitative description of the associated macrofauna (Ribero & Polgar, 2012). Seilacher (1984) observed rapid and sharp changes in the grain size of superficial sediments throughout the intertidal zone, occurring over a four-year period (1979-1983). In particular, the tidal flat was either covered by a layer of mud overlapping a shell bed, or by a shelly substrate, on top of which he recorded the presence of rapidly growing "Sabellaria reeflets" (Seilacher, 1984). According to his 'Jeram model', the Jeram shore is normally under positive sedimentary regime, dominated by mud sediments. The mudflat is colonised by infaunal communities, and the sessile epibenthos (e.g., barnacles) is restricted to other organisms or their remains (brachyuran crabs, gastropods and bivalves). Interviews with local fishermen suggested that in the 1920s, a catastrophic storm event established an extensive intertidal lag deposit of infaunal shell material (Seilacher, 1984). After the storm, a different and dominant epibenthos (sabellariid polychaetes, bryozoans, oysters, solitary corals, large barnacles) developed on top of the shell bed. As the mud gradually buried the shell bed and its encrusting community, the former dominant infaunal community was re-established. Since then, the mud layer has been repeatedly winnowed by storm events, and its infaunal shell content projected onto the previous shell lags, including the reference level of the 1920s. This model predicts that both epifaunal and infaunal communities are repeatedly mixed up in an increasingly thick shell lag by frequent and intense storm events, with no alternating layers of mud and shell beds.

In this study, the species composition of the Jeram polychaete community is presented, and observations of its spatial extent and temporal dynamics are provided, including measurements of the height, tube density, and tube diameter of the sabellariid clumps. Hypotheses on the reef's sedimentological and ecological processes are also discussed.

MATERIAL AND METHODS

Field and laboratory work. The Jeram beach [= Pantai Jeram], Selangor; 3°13'27"N, 101°18'13"E) is a tidal flat on the west coast of the Malay Peninsula (Fig. 1), 3.8 km north of the mouth of Sungai [= river] Sembilang and 3.3 km south of the mouth of Sungai Buluh. During spring low tides, the exposed tidal flat extends from sea to land for approximately 800 m (Fig. 1). The tidal flat is fringed by a mangrove stand of stunted *Avicennia alba* Blume and scattered trees of *Sonneratia* sp., and it is crossed by Sungai Jeram [= Jeram creek].

Five surveys were made on 7 December 2010, 19 January 2011, 7 August 2012, 30 November 2012 and 26 April 2013. Six sites were georeferenced during spring low tides when the *Sabellaria* reef was in place (December 2010); along the exposed intertidal zone, and along the northern margin of a large barrier south of Jeram creek (Fig. 1). Two sites (A, B) were positioned in the first and the last patch of the inner reef, one site (C) in the back reef, one (D) on the reef flat, one (E) along the northern exposed margin of the reef, and one (F) along its western exposed margin.

One qualitative sample of substrate or reef tubes (~ 1 L) was collected at each site during each survey. Large errant species were collected by digging and sorting ~ 75 L of substrate inside a quadrat (50×50 cm) dug to a depth of 30 cm (n = 1 per site). Measurements of the clumps' height relative to ground level were also conducted in August and November 2012.

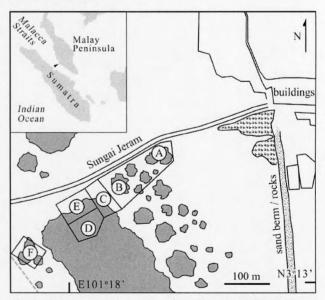


Fig. 1. Jeram Beach and sampling sites. Diagram of the polychaete reef as in December 2010. Sites: A, B (inner reef patches); C (back reef); D (reef flat); E (northern exposed margin); and F (western exposed margin). Hatched line = water's edge during spring low tide; crosses = trees of *Avicennia alba* and *Sonneratia* sp.; stippled area = sand berm; shaded areas with black contours = polychaete reefs. Map redrawn from a satellite image (Google Earth Plus, v. 7.0, 2012). Inset: black arrow = Jeram.

14

1.

Table 1. Polychaete species and morphospecies collected in the Jeram Reef. First records: SA = new record for the South China Sea, Malacca Straits (including the Malay Peninsula) and Andaman Sea (Hylleberg et al., 1986; Tan & Chou, 1993; Paxton & Chou, 2000; Aungtonya et al., 2002; Chan, 2009; Rajasekaran & Fernando, 2012; Idris & Arshad, 2013); MP = new record only for the Malay Peninsula (Tan & Chou, 1993; Chan, 2009; Idris & Arshad, 2013).

Family, species	First records
Chrysopetalidae	
Paleaequor breve (Gallardo, 1968)	MP
Eunicidae	
Lysidice sp. 1	
Lysidice sp. 2	
Marphysa sp. 1	
Glyceridae	
Glycera nicobarica Grube, 1868	MP
Lumbrineridae	
Lumbrineris sp. 1	
Nereididae	
Ceratonereis (Composetia) burmensis (Monro, 1937)	
Laevispinereis sp. 1	
Leonnates crinitus Hutchings & Reid, 1991	SA
Neanthes willeyi (Day, 1934)	MP
Nectoneanthes oxypoda (Marenzeller, 1879)	
Nicon sp. 1	
Perinereis maindroni Fauvel, 1943	SA
Perinereis singaporiensis (Grube, 1878)	
Onuphidae	
Diopatra claparedii Grube, 1878	
Pilargidae	
Cabira sp. 1	
Sigambra sp. 1	MP
Polynoidae	
Lepidonotus sp. 1	
Lepidonotus sp. 2	
Lepidonotus sp. 3	
Lepidonotus cf. sublevis Verrill, 1873	SA
Parahalosydnopsis tubicola (Day, 1973)	SA
Phyllodocidae	
Eulalia sp. 1	
Sabellariidae	
Sabellaria sp. 1	
Spionidae	
Polydora cavitensis Pillai, 1965	MP
Terebellidae	
Loimia verrucosa Caullery, 1944	SA

Samples were haphazardly selected within each site, transported to the lab, sorted, and specimens were euthanised by chilling at 2-4°C or freezing at -25°C, then fixed in 10% formalin or 70% ethanol, and preserved in 70% ethanol. In the absence of phylogenies for most of the taxa considered in this study, the definition of species adopted here is the morphospecies concept as defined by Cronquist (1978), i.e., species are the smallest groups that are consistently and persistently distinct, and distinguishable by ordinary means. Where these taxonomic groups matched existing described species we have applied the appropriate Linnean binomial, otherwise we have used morphospecies units (sp. 1, sp. 2, etc.). Our proposed species are therefore hypotheses which are falsifiable when independent data, for example morphological synapomorphies and DNA sequences, become available. Genus group determinations were made using Wilson et al. (2003) and species identifications were made using regional checklists and revisionary studies, including Hylleberg et al. (1986), Tan & Chou (1993), Paxton & Chou (2000), Aungtonya et al. (2002), Chan (2009), Rajasekaran & Fernando (2012) and Idris & Arshad (2013).

When the reef was dominated by aggregations of sabellariids (December 2010), the density (tubes m^{-2}) and the diameter (mm) of tube openings were also measured. Tube density was measured counting all the tubes contained in digital photos containing 2–4 quadrats of 5×5 cm each (n = 30 quadrats, i.e. 1–2 photos per site, or 4-8 quadrats per site; Photoshop CS2 v. 9.0 ©Adobe). Tube diameters were measured in each collected sample (1 L), on haphazardly selected clusters of 30 adjacent tubes (n = 180 tubes, i.e. one cluster of 30 tubes per site). Measurements were taken with a digital calliper to the nearest 0.1 mm.

Statistical analyses. To explore the degree of association between polychaete species and morphospecies relative to space (sampling sites) and time (surveys), we performed hierarchical cluster analyses, utilising the Jaccard similarity index and the strong linkage aggregation method (Johnson & Wichern, 1992). Groups of taxa were considered, which corresponded to an arbitrary similarity cut-off value of 0.65. Distances from missing values were calculated by pairwise deletion (Hammer & Harper, 2005). All analyses

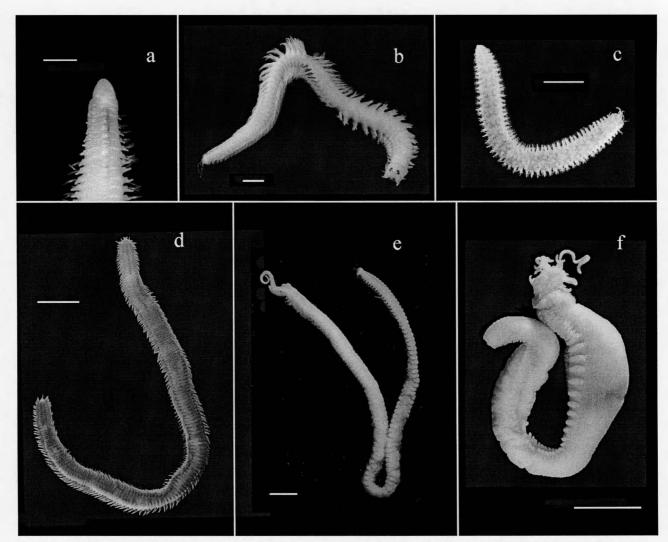


Fig. 2. Some of the species found in this study. a = Lumbrineris sp. 1 (scale bar = 1 mm); b = Perinereis maindroni (scale bar = 1 mm); c = Parahalosydnopsis tubicola (scale bar = 5 mm); d = Eulalia sp. 1 (scale bar = 3 mm); $e = Polydora \ cavitensis$ (scale bar = 1 mm); $f = Loimia \ vertucosa$ (scale bar = 5 mm).

..

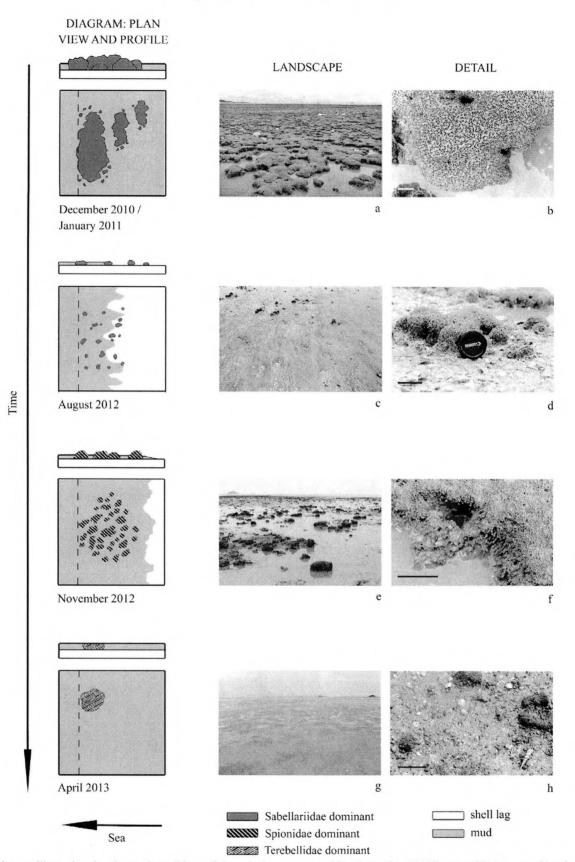


Fig. 3. Diagram illustrating the observed conditions of the polychaete communities. December 2010/January 2011: a = reef barriers; b = detail of a clump of *Sabellaria* sp. 1 (scale bar = 5 cm). August 2012: c = exposed shell bed, with erosive ridges perpendicular to the shore line with small (longest dimension: 5–20 cm) and scattered clumps of *Sabellaria* sp. 1; d = detail of a polychaete clump, on top of the shell lag (scale object's diameter = 5 cm). November 2012: c = polychaete reef, with larger and more tightly packed clumps than in c; f = detail of a clump mainly formed by tubes of spionids (scale bar = 3 cm). April 2013: g = the shore covered by a mud layer; h = detail of a patch of coarse sediments, heavily colonised by terebellid worms (scale bar = 10 cm); hatched lines: water's edge during spring low tide

Polgar et al.: Polychaetes from a Sabellaria reef

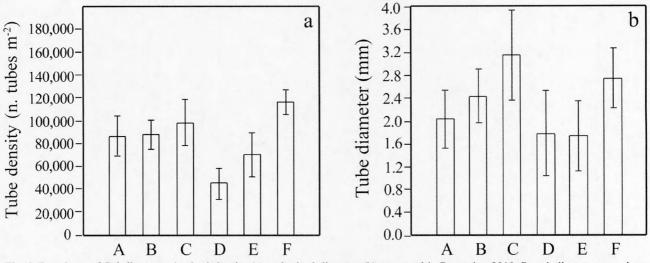


Fig. 4. Bar charts of *Sabellaria* sp. 1 tubes' density (a) and tubes' diameter (b) measured in December 2010. Bars indicate mean values, and whiskers indicate one-sigma intervals based on standard deviations.

were conducted using PAST v.2.09 (Hammer et al., 2001; Hammer & Harper, 2005).

RESULTS

Community composition. Overall, 26 species and morphospecies from 12 families were found (Fig. 2, Table 1, Online Resource 1). Five species are new records for a geographic area including the South China Sea, the Malacca Straits and the Andaman Sea (Hylleberg et al., 1986; Paxton & Chou, 2000; Aungtonya et al., 2002; Chan, 2009; Rajasekaran & Fernando, 2012; Idris & Arshad, 2013); four species plus the morphospecies *Sigambra* sp. 1 are new records for the Malay Peninsula only (Tan & Chou, 1993; Chan, 2009; Idris & Arshad, 2013).

Field surveys and measurements. In December 2010, the reef was made of several elongated barriers or patches along coast (Fig. 3a), formed by clustered and fused clumps of polychaete tubes (Fig. 3b). The barriers were several hundred metres long and 50-200 m wide. The primary builder species was Sabellaria sp. 1, occurring at all sites in this survey (Table 2). During spring low tide, the surveyed reef barrier spanned through the lower and middle intertidal zones, from a point at ~200 m from the supratidal sand berm, down to the sea water's edge (Fig. 1). Clusters of smaller clumps and ball-shaped structures of 50-100 cm in diameter hemmed the reef's margins (sites A, B, F; Fig. 1). The superficial substrate was muddy, and excavations indicated that the clumps grew on top of a shell lag. The clumps' height was 20-50 cm above ground level (Ribero & Polgar, 2012). The mean (± standard deviation) tube density of the primary builders per site was $89,467 \pm 27,485$ tubes m^{-2} , n = 30 (26,000–131,600 tubes m^{-2} ; Online Resource 2). The average tube diameter was 2.3 ± 0.8 mm, n = 180(0.5-4.5 mm; Online Resource 3).

Ten polychaete taxa were collected during this survey. In particular, the secondary tube builder *Polydora cavitensis* and the errant species *Perinereis maindroni* occurred at all sites

(Table 2). *Lysidice* sp. 1, *Lysidice* sp. 2, *Neanthes willeyi* and *Lepidonotus* cf. *sublevis* were collected in the inner and back reef (sites A, B, and C, respectively; Table 2).

In January 2011, the shore was covered by mud and the condition of the sabellariid reef was essentially the same of December 2010. No samples were collected during this survey.

In August 2012, only scattered, visibly eroded clumps of Sabellaria sp. 1 were observed, whose mean height per site increased in a seaward direction (overall mean = 10.0 $cm \pm 5.0$ cm, n = 13; Online Resource 4a; Fig. 3c, d). A shell lag was exposed in sites A, B and C (Figs. 1; 3c), and the superficial substrate was richer in mud towards the sea. The shell lag was crossed by numerous parallel ridges, perpendicular to the shore and partially filled with mud (Fig. 3c). Along the western exposed margin, the clumps were more eroded. Excavations showed that these clumps grew on top of the shell bed, at a depth of 10-15 cm. No buried polychaete clumps were found below the mud. Only six species were collected during this survey (Table 2). The only tubiculous polychaetes in the scattered and eroded reef clumps were Sabellaria sp. 1 and Loimia verrucosa. This survey was characterised by the presence of the errant polychaetes Nectoneanthes oxypoda and Lepidonotus sp. 1, found in the lower intertidal zone (sites E, F; Fig. 1; Table 2). Marphysa sp. 1 and the tubiculous Diopatra claparedii were also collected in this survey.

In November 2012, the polychaete clumps were both larger and more tightly packed than three months earlier (Figs. 3e, f). The shell bed was found below 15-20 cm of mud throughout the intertidal zone, except at sites A and B, where it was exposed. The mean height per site of the polychaete clumps was 11-19 cm (overall mean 14.5 cm \pm 5.1 cm, n = 58; Online Resource 4b), and were mainly composed of tubes of *Polydora cavitensis* (Fig. 3f), with few scattered tubes of *Sabellaria* sp. 1. The polychaete assemblage included 17 species. The high species richness observed in this survey

Table 2. Spatial and temporal species distributions. Upper case letters indicate sites (Fig. 1). ? = Absence/presence data for sites A and C are not available for the survey of August 2012. Shaded
areas = dominant builders. Species abbreviations: Chrysopetalidae: bre = Paleaequor breve; Eunicidae: lys1 = Lysidice sp. 1, lys 2 = Lysidice sp. 2, mar = Marphysa sp. 1; Glyceridae: nic = Glycera
nicobarica; Lumbrineridae: lum = Lumbrineris sp. 1; Nereididae: bur = Ceratonereis (Composetia) burmensis, cri = Leonnates crinitus, lae = Laevispinereis sp. 1, mai = Perinereis maindroni, nicon
= Nicon sp. 1, oxy = Nectoneanthes oxypoda, sin = Perinereis singaporiensis, wil = Neanthes willeyi; Onuphidae: cla = Diopatra claparedii; Phyllodocidae: cul = Eulalia sp. 1; Pilargidae: cab =
Cabira sp. 1; sig = Sigambra sp. 1; Polynoidae: lep1 = Lepidonotus sp. 1, lep2 = Lepidonotus sp. 2, lep3 = Lepidonotus sp. 3, sub = Lepidonotus cf. sublevis, tub = Parahalosydnopsis tubicola;
Sabellariidae: sab = Sabellaria sp. 1; Spionidae: cav = Polydora cavitensis; Terebellidae: ver = Loimia verrucosa (see also Tab. 1).

Species		26 Aj	pr 201	3 (Abs	sence)			30 N	ov 201	2 (Gr	owth)			7 Dec	2010	(Stagn	ation)			7 Aug	2012	(Destr	uction)	
	А	В	С	D	E	F	А	В	С	D	Е	F	А	В	С	D	E	F	А	В	С	D	E	F
bre						×													?		?			
bur							×												?		?			
cab						×						×							?		?			
cav						×	×	×	×	×	×	×	×	×	×	×	×	×	?		?			
cla																			?		?		×	
cri						×			×										?		?			
eul							×												?		?			
sab							×	×	×	×	×	×	×	×	×	×	x	×	×	×	×	×	×	×
lae							×												?		?			
lep1																			?		?			×
lep2						×													?		?			
lep3						×	×		×			×			×		×		?		?			
lum						×			×										?		?			
lys1															×				?		?			
lys2													×						?		?			
mai						×	×		×			×	×	×	×	×	×	×	?		?			
mar						×	×	×	×	×									?		?			×
nic						×	×												?		?			
nicon							×												?		?			
oxy																			?		?			×
sig						×													?		?			
sin							×												?		?			
sub															×				?		?			
tub						×			×	×							×		?		?			
ver						×	×		×	×		×					×		?		?			×
wil									×					×					?		?			
Totals:	0	0	0	0	0	13	12	3	10	5	2	6	4	4	6	3	6	3	1	1	1	1	2	5

A STATE AND A STAT

5

:

(Fig. 5a) was mainly due to seven nereidid species (Table 2). Except *Perinereis maindroni*, which was also found at site F, all these nereidids were found in the inner reef (site A), where the shell lag was exposed, and in the back reef (site C; Fig. 5b; Table 2).

In April 2013, the reef completely disappeared, and the whole tidal flat was covered by a superficial layer of mud (Fig. 3g). Excavations demonstrated the presence of a shell lag at a depth of 15-30 cm. No buried clumps of polychaete tubes were found. An isolated ~100 m wide patch of sand and shell debris was observed at site F, heavily colonised by Loimia verrucosa (Fig. 3h). Thirteen polychaete species were found here (Table 2). A few, small sabellariid clumps (height ~5-10 cm, longest dimension ~5-20 cm) were scattered inside this patch, but no live sabellariid polychaetes were found inside. These empty tubes were colonised by L. verrucosa and Marphysa sp. 1. Parahalosydnopsis tubicola was often observed to co-occur in the same tubes of L. verrucosa. The tubiculous Polydora cavitensis was also present in this patch, together with the predatory Lumbrineris sp. 1. No polychaetes were found in the other sites, but we observed pairs of openings (spaced at ~60 cm) in all other sites, possibly corresponding to large U-shaped burrows dug by polychaete worms.

Species richness: temporal and spatial patterns. Polychaete species richness varied both in time and space (Fig. 5). The highest richness was recorded in November 2012 (17 species) and the lowest in August 2012, when single representatives of six families were recorded (Fig. 5a). Except the seaward exposed margin (F), where species richness increased over time (Fig. 5b), values were higher in December 2010 and November 2012 than in August 2012 and April 2013. Overall, the number of species was higher in marginal and more exposed sites (A, F) than in internal sites (D, E), except the seaward portion of the inner reef (site B), which was less rich than the back reef (site C; Figs. 1, 5c). A similar pattern was observed in November 2012; species richness increased in a seaward direction both in August 2012 and April 2013. In December 2010, a comparable number of species was recorded at all sites (Fig. 5d).

Polychaetes' temporal and spatial distribution. The temporal and spatial species distributions (Table 2) are summarised by the dendrograms of cluster analyses (Fig. 6).

Six groups of species (T1–T6) were associated with different surveys (Fig. 6a). Groups T2 and T3 include species that were found in November 2012 and at least one more survey, including the three tube builders: *Sabellaria* sp. 1, *Polydora cavitensis* and *Loimia verrucosa*. In particular, the latter species (group T2) was collected in all surveys. *Marphysa* sp. 1 (group T2) was also collected in August 2012 (Table 2). Each of the other groups (T1, T4, T5, T6) includes species that were all collected in a single survey. In particular, T4 includes five nereidids, *Eulalia* sp. 1 and *Cabira* sp. 1, all collected in November 2012. *Leonnates crinitus* and *Cabira* sp. 1 were also collected in April 2013 (Table 2).

Four groups of species (S1–S4) are associated with different sites (Figs. 1, 6b). Group S2 includes species that were found in the back reef and the seaward exposed margin (sites C and F, respectively), plus at least two different sites. In particular, the tube builders *Sabellaria* sp. 1 and *P. cavitensis*, and the errant *Perinereis maindroni* were found at all sites. The tubiculous *L. verrucosa* was found at all sites, except the seaward portion of the inner reef (site B; Table 2). Groups S3 and S4 include species that were all collected in one site. In particular, S4 includes four nereidids, *Eulalia* sp. 1 and *Lysidice* sp. 2, which were only found in the landward portion of the inner reef (site A). In group S1, all the species were found in the seaward exposed margin (site F). *Glycera nicobarica* was also found at site A, and *Lumbrineris* sp. 1 was also found in the back reef (site C; Table 2).

DISCUSSION

Insights on the reef's dynamics. The ecosystem's states observed during the different surveys are consistent with the four phases of a classical cycle of a sabellariid reef (Gruet, 1986). In this view, our surveys can be defined as: (i) absence or pre-settlement (April 2013); (ii) settlement or growth (November 2012); (iii) stagnation (December 2010, January 2011); (iv) destruction (August 2012). In particular, these phases are associated with a conspicuous turnover of the polychaete community's composition.

During the absence phase (April 2013), the tubiculous Loimia verrucosa was a dominant component of the community, forming dense aggregations. In all other surveys, L. verrucosa was found at lower densities in almost all the sites (Fig. 6; Table 2). This indicates that this species, being capable of colonising mud deposits, becomes dominant when no hard substrate is available in the system. The co-occurrence of Parahalosydnopsis tubicola in its tubes suggests a speciesspecific association, since P. tubicola has been already found in mutualistic association with the congeneric Loimia medusa (Savigny in Lamarck, 1818) in other parts of the Indo-Pacific (Martin & Britayev, 1998). It can be reasonably hypothesised that this isolated patch of coarser sediments was determined by the feeding and tube building activity of L. verrucosa. This species appears to establish and maintain patches of coarser sediments when the superficial substrate is dominated by mud deposits, possibly facilitating the establishment of sabellariid colonies in the Jeram system. Loimia verrucosa is a surface deposit feeder, like its congener, L. medusa (see Llanso & Diaz, 1994). Due to its feeding strategy, this latter species can effectively destabilise mud substrates, by decreasing the sedimentation rate of finer particles (Luckenbach, 1986). High densities of the terebellid Lanice conchilega (Pallas, 1766) can increase the coarse sand fraction and heterogeneity of the sediment (Rabaut et al., 2007), thus facilitating the establishment of sabellariid colonies on mud substrates (Larsonneur et al., 1994). In general, this phase was characterised by the presence of opportunistic species that both occurred in at least two different phases (group T2; Fig. 6a), and in at least two different zones (group S2; Fig. 6b), and by the absence of Sabellaria sp. 1, which occurred in all other phases. Paleaequor breve, Sigambra

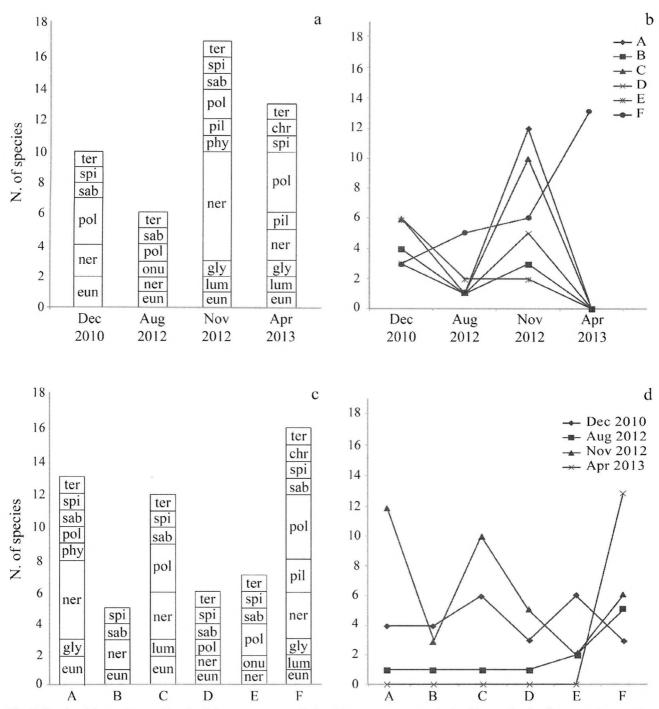


Fig. 5. Species richness (grouped by family): per survey, at all sites (a); per survey, at each site (b); per site, in all surveys (c); per site, in each survey (d); chr = Chrysopetalidae, eun = Eunicidae, gly = Glyceridae, lum = Lumbrineridae, ner = Nereididae, onu = Onuphidae, phy = Phyllodocidae, pil = Pilargidae, pol = Polynoidae, sab = Sabellariidae, spi = Spionidae, ter = Terebellidae.

sp. 1 and *Lepidonotus* sp. 2 were exclusively found in this phase (Table 2).

The settlement or growth phase (November 2012) corresponded to the richest polychaete assemblage, and the dominant tube builder was the spionid *Polydora cavitensis*. This species was collected in all the sites and in almost all surveys (Table 2). Spionids are typical pioneer species, which can rapidly colonise disturbed habitats during post-disturbance and earlysuccessional phases (e.g., *Polydora ligni* Webster, 1879 = *Polydora cornuta* Bosc, 1802; see Grassle & Grassle, 1974; Pearson & Rosenberg, 1978; Gallagher et al., 1983; Zajac, 1991). The nereidids, four ones exclusively collected in this phase (Table 2), include species found in soft substrates, and species opportunistically colonising both soft and hard substrates, such as *Ceratonereis (Composetia) burmensis* and *Perinereis singaporiensis*, respectively (Paterson et al., 2004; Metcalfe & Glasby, 2008). This reasonably indicates that the unusually high number of nereidid species during this phase in Jeram (e.g., Frith et al., 1976; Nakao et al., 1989; Sarkar et al., 2005) is related to the higher habitat complexity offered by the highly heterogeneous substrate

Polgar et al.: Polychaetes from a Sabellaria reef

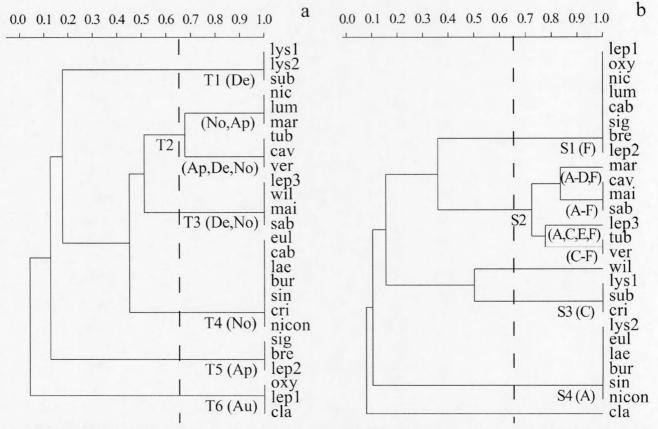


Fig. 6. Hierarchical cluster analyses of species relative to time (a) and space (b). In (a), six groups of species (T1–T6) are associated with different surveys; in parentheses: surveys in which all the group's components were found (De = 7 December 2010; No = 30 November 2012; Au = 7 August 2012; Ap = 26 April 2013; Fig 2). In (b), four groups of species (S1–S4) are associated with different sites; *in parentheses*: sites where all the group's components were found (A–F; Fig. 1); 'wil' (found at sites B and C) and 'cla' (found at site E) were not included in any group. Vertical dashed lines: 0.65 similarity cut-off value. Species' abbreviations as in Table 2.

conditions. Several other polychaetes were also found in the previous phase, such as *Marphysa* sp. 1, *Lumbrineris* sp. 1 and *Glycera nicobarica* (group T2; Fig. 6a), when they all occurred in a more seaward direction (Table 2). Other species were also found in the next stagnation phase, such as the tubiculous *Sabellaria* sp. 1 and *L. verrucosa*, and *P. tubicola* (groups T2, T3; Fig. 6a).

During the stagnation phase (December 2010), three species (*Lysidice* sp. 1, *Lysidice* sp. 2 and *Lepidonotus* cf. *sublaevis*) were exclusively found in this phase, in the higher intertidal zone (group T1; Fig. 6a). The presence of the eunicids *Lysidice* sp. 1 and *Lysidice* sp. 2 only when the sabellariid reef was best developed may reflect a preference for reefal habitats for some members of this group. Three species only occurred in this and in the previous phase (group T3; Fig. 6a; Table 2).

During the destruction phase (August 2012), the superficial substrate was dominated by shell deposits. The thick shell bed typically inhibits sediment-destabilising infaunal borers (taphonomic inhibition, sensu Kidwell & Jablonski, 1983), as also noted by Seilacher (1984) in Jeram. Given the mutually exclusive occurrence of sediment-stabilising and destabilising species in soft-bottom ecosystems (Posey, 1987; Volkenborn et al., 2009), the inhibition of bioturbators would further facilitate sediment-stabilising tube-builders, promoting a shift from a community dominated by infaunal organisms to a community dominated by epibenthic organisms (Reise, 2002), thus preparing the conditions for the pre-settlement phase, and completing the cycle. The three species (*Lepidonotus* sp. 1, *Nectoneanthes oxypoda* and *Diopatra claparedii*) which characterise this phase (group T6; Fig. 6a) occurred in the lower intertidal zone (sites E, F). The other species were opportunists, which occurred in at least three different phases and five different sites (Table 2).

Species richness: spatial and temporal patterns. The observed temporal patterns of species richness are largely consistent with Gruet's model (1986), with lower levels at all sites except F during the absence phase (April 2013), highest levels during the settlement or growing phase (November 2012), intermediate levels during the stagnation phase (December 2010), and again lower levels during the destruction phase (August 2012). Similar temporal patterns of species richness were observed in other benthic intertidal communities of polychaetes and other organisms, such as aggregations of *Lanice conchilega*, reefs of *Sabellaria alvelolata*, and seagrass communities (Cunningham et al., 1984; Kirkman, 1985; Van Hoey et al., 2008). Such patterns are consistent with the general properties of ecological successions (Connell, 1978; Pearson & Rosenberg, 1978).

The observed pattern of spatial variability of the species richness is consistent with the more homogeneous conditions of the core site D, relative to the more heterogeneous conditions of the marginal zones, which are characterised by higher levels of habitat diversity, such as crevices and pools (Cunningham et al., 1984), forming ecotones. The lower richness of site B is possibly an effect of the smaller size of the reef patches in this area. During the absence phase (April 2013), the unsuitable conditions of more terrestrial zones probably determined the observed increasing trend of species richness in a seaward direction. During the growing phase (November 2012) the overall spatial pattern was particularly evident, while it was less apparent during the stagnation phase (December 2010), probably due to the generally more homogeneous conditions of this latter phase. During the destruction phase (August 2012), the pattern was analogous to that observed during the absence phase, although less extreme.

Polychaetes' spatial and temporal distribution. Cluster analyses showed that this community includes both opportunists, associated with different phases and sites, and specialists, which were only found in specific phases and sites. In particular, the three tubiculous frame builders (*Polydora cavitensis*, *Sabellaria* sp. 1 and *Loimia verrucosa*) occurred in more sites and in more phases, while errant polychaetes tended to be associated with specific phases or sites.

This suggests that numerous errant species depend on more specific microhabitat conditions, which can be provided by the structures built by the pioneer tubiculous builders. In fact, most of the errant species found only in the seaward exposed margin (site F) during the absence phase (e.g., Glycera nicobarica, Leonnates crinitus, Lepidonotus sp. 3, Lumbrineris sp. 1, Marphysa sp. 1), occurred in higher intertidal areas during the growth phase, where the builders established a reef. This suggests that the builders acted as ecosystem engineers, being the first to re-colonise the middle and upper intertidal zones from the lower intertidal zone during the growth phase, thus mediating the colonisation of these zones by several errant species. In this view, builders would have facilitated a terrestrialization process, enabling the colonisation of the middle and upper intertidal zone by species that would be otherwise restricted to the lower intertidal zone.

Insights on reef dynamics: the 'Jeram model'. Our observations are consistent with the 'Jeram model' outlined by Seilacher (1984). According to this model, the reef grows on top of the residual shell bed, which is exposed by storm events, and the mud gradually deposits at the base of the reef during inter-storm periods (overall positive sedimentary balance). This model predicts alternating periods of muddy and shelly substrates with associated epibenthic and infaunal communities, driven by fluctuating hydrodynamic conditions.

The mud can completely cover the shell lag before the reef can be re-established, as we observed in April 2013. During this absence phase, our observations suggest that terebellid polychaetes may facilitate the re-establishment of the colonies

of sabellariids in the lower intertidal zone by establishing patches of coarser superficial sediments. During the growth phase, as we observed in November 2012, the reef would expand due to the growth of pioneer polychaete builders, as also observed by Seilacher (1984), in "post-storm conditions". This allows numerous associated species to colonise the middle and upper intertidal zones, migrating in a landward direction. The presence of an exposed shell lag in the upper intertidal zone (sites A, B) during this phase indicates that only extensive destructive events affecting the middle and lower intertidal zone are able to effectively destroy the reef, while minor destructive events can maintain the community at an early successional stage. During any prolonged absence of destructive events, the reef can expand and colonise large portions of the intertidal flat, as observed in December 2010 and January 2011. At any time, the height of the reef clumps above the ground level is then the result of the average growth rate of the polychaete clumps, the action of erosive processes, and mud sedimentation rates. The reef can then be destroyed by storm events that are sufficiently strong to erode both the mud layer and the reef along large sections of the intertidal zone, such as those that possibly occurred during the summer monsoon that preceded our observations of August 2012.

If the reef is affected only by stronger storm events, the cycle's periodicity might be more irregular than monsoons, or even follow longer atmospheric cycles, as observed in other polychaete reefs (e.g., El Niño Southern Oscillation; Pohler, 2004).

Intense storms and monsoons can also affect the salinity of the tidal flat, especially if rain spells occur prevalently during low tide (Broom, 1982). The lethal effect of low salinity levels caused by tropical storms has been documented in estuarine and shallow subtidal benthic communities (Boesch et al., 1976), and might prevail or act in synergy with the effects of storms' mechanical erosion on *Sabellaria* reefs. In fact, other species of *Sabellaria* are rather intolerant of low salinity levels (Holt et al., 1998).

Our observations further suggest that the ecological succession triggered by drastic environmental changes in this ecosystem might also be driven by specific synecological interactions (e.g., Connell & Slatyer, 1977; Seilacher, 1984; Zajac & Whitlatch, 1985).

No other intertidal sabellariid reefs were previously recorded along the west coast of the Malay Peninsula. This might be due to a lack of specific environmental conditions needed for larval settlement and tube construction, such as appropriate grain size composition of sediments and suspended particles, respectively (Naylor & Viles, 2000). In fact, the Jeram shore has a divergent grain size composition compared to other tidal flats along the west coast of the Malay Peninsula, with smaller percentages of clay, silt and very fine sand, and higher percentages of fine sand and coarse shell material (Chong et al., 2012), consistent with the typical habitat of *Sabellaria* species. In this case, during the growth phase sabellariid larvae may re-colonise the tidal flat recruiting from small remnants of reef patches survived after the destruction phase. It appears improbable that the source of the larvae is a subtidal portion of the reef, since *Sabellaria* species often have species-specific depth ranges (Holt et al., 1998; Pohler, 2004). However, the recent discovery of gregarious polychaete patches on the intertidal shore of Tanjung Bungah (Penang, Malaysia, Mahadi Mohammad pers. comm.), suggests that other unrecorded reefs or patches can possibly occur along the west coast of the Malay Peninsula, and that larval recruitment might occur from other sites. In general, the knowledge of frame-building polychaetes is considerably fragmentary in this region, as suggested by other authors (Paxton & Chou, 1994; Idris & Arshad, 2013).

Concluding remarks. A systematic and quantitative investigation of the influence of climatic conditions and synecological interactions on this reef is needed in order to test the discussed hypotheses. The large number of new species and first records found in this study also highlights the need for further research and taxonomic surveys in this scarcely studied region. Specific monitoring programs and conservation policies should be adopted to sustainably manage this reef, and document the presence and state of similar biogenic structures along the coasts of the Malay Peninsula.

ACKNOWLEDGEMENTS

Thanks to Salvatore Milli (University of Rome La Sapienza) for his revision of the manuscript, and to Colin George Moore (Heriot-Watt University, Edinburgh) and Ralph Vorberg (Marine Science Service, Dassendorf) for their constructive comments. Thanks to Charlotte Watson (Museum and Art Gallery of the Northern Territory, Darwin) for her help in the discrimination of the chrysopetalid species. Thanks to A. Sasekumar (University of Malaya, Kuala Lumpur) for his assistance during the first survey, to Laura Ribero for her help in the field, in the laboratory and for her comments, and to Hj. Hussin Azhar (University of Malaya, Kuala Lumpur) and Mahadi Mohammad (Universiti Sains Malaysia, Penang) for their communications.

LITERATURE CITED

- Aungtonya C, Thaipal S & Bussarawit S (2002) A list of polychaetes (Annelida) in the reference collection database of the Phuket Marine Biological Center, Thailand. Phuket Marine Biolological Center Special Publication, 24: 21–32.
- Badve RM (1996) Observations on polychaete genus *Sabellaria* along the south and west coast of India. Current Science, 70(5): 402–405.
- Bailey-Brock JH, Kirtley DW, Nishi E & Pohler S (2007) Neosabellaria vitiensis n. sp. (Annelida: Polychaeta: Sabellariidae) from shallow water of Suva Harbour, Fiji. Pacific Science, 61(3): 399–406.
- Barrios LM, Chambers SJ, Ismail N, Guzman HM & Mair JM (2009) Distribution of *Idanthyrsus cretus* (Polychaeta: Sabellariidae) in the Tropical Eastern Pacific and application of PCR-RAPD for population analysis. Proceedings of the 9th International Polychaete Conference, Zoosymposia, 2: 487–503.
- Boesch DF, Diaz RJ & Virnstein RW (1976) Effects of tropical storm Agnes on soft-bottom macrobenthic communities of

the James and York estuaries and the lower Chesapeake Bay. Chesapeake Science, 17(4): 246–259.

- Bosc LAG (1801) Histoire naturelle des vers: contenant leur description et leurs moeurs, avec figures dessinées d'après nature. Guilleminet, Paris 2: 97–115, pls 15, 16.
- Bosence DWJ (1979). The factors leading to aggregation and reef formation in *Serpula vermicularis* L. In: Larwood G, Rosen BR (eds.) Biology and Systematics of Colonial Organisms. Systematics Association Special Volume No 11. Academic Press, London and New York. Pp. 299–318.
- Broom MJ (1982). Structure and seasonality in a Malaysian mudflat community. Estuarine, Coastal and Shelf Science, 15(2): 135–150.
- Callaway R, Desroy N, Dubois SF, Fournier J, Frost M, Godet L, Hendrick VJ & Rabaut M (2010) Ephemeral bio-engineers or reef-building polychaetes: how stable are aggregations of the tube worm *Lanice conchilega* (Pallas, 1766)? Integrative and Comparative Biology, 50(2): 237–250.
- Caullery M (1944) Polychètes Sédentaires de l'Expédition du Siboga: Ariciidae, Spionidae, Chaetopteridae, Chlorhaemidae, Opheliidae, Oweniidae, Sabellariidae, Sternaspidae, Amphictenidae, Ampharetidae, Terebellidae. Siboga-Expeditie Uitkomsten op Zoologisch, Bonatisch, Oceanographisch en Geologisch gebied verzameld in Nederlandsch Oost-Indië 1899-1900 XXIV 2 bis: 1–204.
- Chamberlin RV (1919) The Annelida Polychaeta [Albatross Expeditions]. Memoirs of the Museum of Comparative Zoology at Harvard College, 48: 1–514.
- Chan WMF (2009) New nereidid records (Annelida: Polychaeta) from mangroves and sediment flats of Singapore. Raffles Bulletin of Zoology, 22: 159–172.
- Chen C & Dai C-F (2009) Subtidal sabellarid reefs in Hualien, eastern Taiwan. Coral Reefs, 28(1): 275.
- Chong VC, King B & Wolanski E (2012) Physical features and hydrography. In: Sasekumar A & Chong VC (eds.) Mangrove and coastal environment of Selangor, Malaysia. University of Malaya, Kuala Lumpur. Pp. 1–15
- Connell JH (1978) Diversity in tropical rain forests and coral reefs. Science, 199: 1302–1310.
- Connell JH & Slatyer RO (1977) Mechanisms of succession in natural communities and their role in community stability and organization. American Naturalist, 111(982): 1119–1144.
- Cronquist A (1978) Once again, what is a species? In: Knutson L (ed.) Biosystematics in Agriculture. Alleheld Osmun, Montclair, NJ. Pp. 3–20.
- Cunningham PN, Hawkins SJ, Jones HD & Burrows MT (1984) The biogeography and ecology of *Sabellaria alveolata*. Nature Conservancy Council CAS report 535
- Cusson M & Bourget E (1997) Influence of topographic heterogeneity and spatial scales on the structure of the neighbouring intertidal endobenthic macrofaunal community. Marine Ecology Progress Series, 150: 181–193.
- Day JH (1934) On a collection of South African Polychaeta, with a catalogue of the species recorded from South Africa, Angola, Mosambique and Madagascar. Journal of the Linnaean Society London, 39(263): 15–82.
- Day JH (1973) Polychaeta collected by U.D. Gaikwad at Ratnagiri, south of Bombay. Zoological Journal of the Linnaean Society London, 52(4): 337–361.
- Dubois S, Retiere C & Olivier F (2002) Biodiversity associated with *Sabellaria alveolata* (Polychaeta: Sabellariidae) reefs: effects of the human disturbances. Journal of the Marine Biological Association of the United Kingdom, 51: 817–826.
- Fauvel P (1911) Troisième note préliminaire sur les polychètes provenant des campagnes de l'Hirondelle et de la Princesse-Alice, ou déposées dans la Musée Océanographique de Monaco. Bulletin de l'Institut Océanographique de Monaco, 194: 1–41.

- Fauvel P (1943) Deux Polychètes nouvelles. Bulletin du Muséum d'Histoire Naturelle, Paris, Ser. 2, 15(4): 200–202.
- Fewkes JW (1889) New Invertebrata from the coast of California. Bulletin of the Essex Institute, 21(7–9): 99–146, pl. 1–7.
- Frith DW, Tantanasiriwong R & Bhatia O (1976) Zonation and abundance of macrofauna on a mangrove shore, Phuket Island. Phuket Marine Biological Center Research Bulletin, 10: 1–37.
- Frost MT, Leaper R, Mieszkowska N, Moschella P, Murua J, Smyth C & Hawkins SJ (2004) Recovery of a biodiversity action plan species in Northwest England: possible role of climate change, artificial habitat, and water quality amelioration. Occasional Publication, Marine Biological Association of the United Kingdom, 16: 57 pp.
- Gallagher ED, Jumars PA & Trueblood DD (1983) Facilitation of soft-bottom benthic succession by tube builders. Ecology, 64(5): 1200–1216.
- Gallardo VA (1968) Polychaeta from the Bay of Nha Trang, South Vietnam. Scripps Institute of Oceanography, University of California NAGA Expedition Report, 4(3): 35–279, pls 1–59.
- Grassle JF & Grassle JP (1974) Opportunistic life histories and genetic systems in marine benthic polychaetes. Journal of Marine Research, 32(2): 253–284.
- Grube AE (1867) Anneliden. Reise der Österreichischen Frégatte Novara um die Erde in den Jahren 1857, 1858, 1859. Unter den Befehlen des Commodore B. von Wüllerstorf-Urbair. Novara-Expedition, Ser. Zoologischer Theil, 2: 1–46.
- Grube AE (1878) Annulata Semperiana. Beiträge zur Kenntniss der Annelidenfauna der Philippinen. Memoires de L'Academie Imperiale des Sciences de St.Petersbourg., Ser. 7, 25(8): 1–300, pls. 1–15.
- Gruet Y (1986) Spatio-temporal changes of sabellarian reefs built by the sedentary polychaete *Sabellaria alveolata* (Linné). Marine Ecology, 7(4): 303–319.
- Hammer Ø & Harper DAT (2005) Palaeontological Data Analysis. Blackwell Publishing, Oxford, 368 pp.
- Hammer Ø, Harper DAT & Ryan PD (2001) PAST: Paleontological statistics software package for education and data analysis.
 Palaeontologia Electronica, 25(7): 2009. http://palaeoelectronica.org/2001_1/past/issue1_01.htm. Accessed 23 December 2013
- Hendrick VJ & Foster-Smith RL (2006) Sabellaria spinulosa reef: a scoring system for evaluating 'reefiness' in the context of the Habitats Directive. Journal of the Marine Biological Association of the United Kingdom, 86: 665–677.
- Holt TJ, Rees EI, Hawkins SJ & Seed R (1998) Biogenic Reefs (volume IX). An overview of dynamic and sensitivity characteristics for conservation management of marine SACs. Scottish Association for Marine Science (UK Marine SACs Project), 170 pp.
- Huang H, Li X-B, Yang J-H, Lian J-S & Huang LM (2008) An outbreak of the colonial sand tube worm, *Phragmatopoma* sp., threatens the survival of scleractinian corals. Zoological Studies, 48(1): 106.
- Hutchings PA & Reid A (1991) The Nereididae (Polychaeta) from Australia - *Leonnates*, *Platynereis* and *Solomononereis*. Records of the Australian Museum, 43(1): 47–62.
- Hylleberg J, Nateewathana A & Bussarawit A (1986) Polychaetes of Thailand. Nereididae (part 1): *Perinereis* and *Pseudonereis* with notes on species of commercial value. Phuket Marine Biological Center Research Bulletin, 43: 1–22.
- Idris I & Arshad A (2013) Checklist of polychaetous annelids in Malaysia with redescription of two commercially exploited species. Asian Journal of Animal and Veterinary Advances, 8: 409–436.
- Johnson RA & Wichern DW (1992) Applied Multivariate Statistical Analysis. Prentice-Hall, Englewood Cliffs. Pp. 584–602.

- Kidwell SM & Jablonski D (1983) Taphonomic feedback: ecological consequences of shell accumulation. In: Tevesz MJS & McCall PL (eds.) Biotic Interactions in Recent and Fossil Benthic Communities. Plenum Press, New York. Pp. 195–248.
- Kirkman H (1985) Community structure in seagrasses in southern Western Australia. Aquatic Botany, 21(4): 363–375.
- Kirtley DW (1994) A review and taxonomic revision of the family Sabellariidae Johnston, 1865 (Annelida: Polychaeta). volume 1. Sabecon Press, Vero Beach, Florida, 223 pp.
- Lamarck JB de (1818) Histoire naturelle des animaux sans vertèbres, présentant les caractères généraux et particuliers de ces animaux, leur distribution, leurs classes, leurs familles, leurs genres, et la citation des principales espèces qui s'y rapportent; précédées d'une introduction offrant la determination des caractères essentiels de l'animal, sa distinction du vegetal et des autres corps naturels, enfin, l'exposition des principes fondamentaux de la zoologie. Paris: Deterville, 612 pp.
- Larsonneur C, Auffret JP, Caline B, Gruet Y & Lautridou JP (1994) The bay of Mont-Saint-Michel: a sedimentation model in a temperate macrotidal environment. Senckenbergiana Maritima, 24(1): 3–63.
- Lechapt JP & Gruet Y (1993) *Bathysabellaria neocaledoniensis*, a new genus and species of Sabellariidae (Annelida, Polychaeta) from the bathyal zones off New Caledonia (Southwest Pacific Ocean). Zoologica Scripta, 22(3): 243–247.
- Lechapt JP & Kirtley DW (1996) *Bathysabellaria spinifera* (Polychaeta: Sabellariidae), a new species from deep water off New Caledonia, southwest Pacific Ocean. Proceedings of the Biological Society of Washington, 109: 560–574.
- Leuckart R. (1849) Zur Kenntnis der Fauna von Island. Archiv für Naturgeschichte, Berlin 15(1): 149–208, pl. 3.
- Linnaeus C (1758) Systema naturae per regna tria naturae, secundum classes, ordines, genera, species, cum characteribus, differentiis, synonymis, locis (10th ed.). Laurentius Salvius: Holmiae. ii, 824 pp.
- Linnaeus C (1767) Systema naturae sive regna tria naturae, secundum classes, ordines, genera, species, cum characteribus, differentiis, synonymis, locis (12th ed.). v. 1 (pt. 2), Lauretii Salvii, Holmiae. Pp 533–1327.
- Llanso RJ & Diaz RJ (1994). Tolerance to low dissolved oxygen by the tubiculous polychaete *Loimia medusa*. Journal of the Marine Biological Association of the United Kingdom, 74(1): 143–148.
- Luckenbach MW (1986) Sediment stability around animal tubes: the roles of hydrodynamic processes and biotic activity. Limnology and Oceanography, 31(4): 779–787.
- Marenzeller E von (1879) Südjapanische Anneliden I. (Amphinomea, Aphroditea, Lycoridea, Phyllodocea, Hesionea, Syllidea, Eunicea, Glycerea, Sternaspidea, Chaetopterea, Cirratulea, Amphictenea). Denkschriften Der Kaiserlichen Akademie der Wissenschaften, Mathematisch-Naturwissenschaftliche Classe, Wien, 41(2): 109–154, pls. 1–6.
- Martin D & Britayev TA (1998) Symbiotic polychaetes: review of known species. Oceanography and Marine Biology: An Annual Review, 36: 217–340.
- McCarthy DA, Kramer PHILIP, Price JR & Donato CL (2008) The ecological importance of a recently discovered intertidal sabellariid reef in St-Croix, US Virgin Islands. Caribbean Journal of Science, 44(2): 223–227.
- Metcalfe KN & Glasby CJ (2008) Diversity of Polychaeta (Annelida) and other worm taxa in mangrove habitats of Darwin Harbour, northern Australia. Journal of Sea Research, 59(1): 70–82.
- Monro CCA (1937). On two new polychaetes from the Indian Ocean. Annals and Magazine of Natural History, 10(19): 531–538.

- Nakao S, Nomura H & Satar MKBA (1989) Macrobenthos and sedimentary environments in a Malaysian intertidal mudflat of the cockle bed. Bulletin of the Faculty of Fisheries Hokkaido University HOSGAD, 40(4): 203–213.
- Naylor LA & Viles HA (2000) A temperate reef builder: an evaluation of the growth, morphology and composition of *Sabellaria alveolata* (L.) colonies on carbonate platforms in South Wales. Geological Society, London, Special Publications 178(1): 9–19.
- Nishi E & Kirtley DW (1999) Three new species of Sabellariidae from Japan. Natural History Research, 5(2): 93–105.
- Nishi E, Bailey-Brock JH, Dos Santos AS, Tachikawa H & Kupriyanova EK (2010). Sabellaria isumiensis n. sp. (Annelida: Polychaeta: Sabellariidae) from shallow waters off Onjuku, Boso Peninsula, Japan, and re-descriptions of three Indo-West Pacific sabellariid species. Zootaxa, 2680(1–25): 20.
- Pallas PS (1766) Miscellanea zoologica. Quibus novae imprimis atque obscurae animalium species describuntur et observationibus iconibusque illustrantur. Petrum van Cleef. Hagi Comitum. xii + 224 pp.
- Pandolfi JM, Robertson DR & Kirtley DW (1998) Roles for worms in reef-building. Coral Reefs, 17(2): 120.
- Paterson GLJ, Aryuthaka C & Kendall MA (2004) A Fieldguide to the Common Marine Flora and Fauna of Ranong. http://cmsdata. iucn.org/downloads/a_field_guide_to_the_common_m_____ fauna_of_ranong__english_.pdf. (Accessed 23 December 2013)
- Pawlik JR, Butman CA & Starczak VR (1991) Hydrodynamic facilitation of gregarious settlement of a reef-building tube worm. Science, 251 (4992): 421–424.
- Paxton H & Chou LM (2000) Polychaetous annelids from the South China Sea. Raffles Bulletin of Zoology, 48: 209–232.
- Pearson TH & Rosenberg R (1978) Macrobenthic succession in relation to organic enrichment and pollution of the marine environment. Oceanography and Marine Biology: An Annual Review, 16: 229–311.
- Pillai TG (1965) Annelida Polychaeta from the Philippines and Indonesia. Ceylon Journal of Science (Biological Science) 5(2): 110–177.
- Pohler SML (2004) The sabellariid worm colonies of Suva Lagoon, Fiji. South Pacific Journal of Natural and Applied Sciences, 22(1): 36–42.
- Posey MH (1987) Influence of relative mobilities on the composition of benthic communities. Marine Ecology Progress Series, 39(1): 99–104.
- Rabaut M, Guilini K, Van Hoey G, Vincx M & Degraer S (2007) A bio-engineered soft-bottom environment: The impact of *Lanice conchilega* on the benthic species-specific densities and community structure. Estuarine, Coastal and Shelf Science, 75(4): 525–536.
- Rajasekaran R & Fernando OJ (2012) Polychaetes of Andaman and Nicobar Islands. In: Venkataraman K, Raghunathan C & Sivaperuman C (eds.) Ecology of Faunal Communities on the Andaman and Nicobar Islands. Springer-Verlag, Berlin Heidelberg. Pp. 1–22.
- Reise K (2002) Sediment mediated species interactions in coastal waters. Journal of Sea Research, 48(2): 127–141.

- Reuter M, Piller WE, Kroh A & Harzhauser M (2009) Foraminifera recycling in worm reefs. Coral Reefs, 29(1): 57.
- Ribero L & Polgar G (2012) The polychaete reefs of Jeram, Selangor. In: Sasekumar A & Chong VC (eds.) Mangrove and coastal environment of Selangor, Malaysia. University of Malaya, Kuala Lumpur. Pp. 87–95.
- Sarkar SK, Bhattacharya A, Giri S, Bhattacharya B, Sarkar D, Nayak DC & Chattopadhaya AK (2005) Spatiotemporal variation in benthic polychaetes (Annelida) and relationships with environmental variables in a tropical estuary. Wetland Ecology and Management, 13(1): 55–67.
- Scoffin TP & Garrett P (1974) Processes in the formation and preservation of internal structure in Bermuda patch reefs. Proceedings 2nd International Coral Reef Symposium, Brisbane, 2: 429–448.
- Seilacher A (1984) The Jeram model: Event condensation in a modern intertidal environment. In: Bayer U & Seilacher A (eds.) Sedimentary and evolutionary cycles. Lecture notes in earth science. Springer-Verlag, Berlin Heidelberg. Pp. 336-341.
- Tan LT & Chou LM (1993) Checklist of polychaete species from Singapore waters (Annelida). Raffles Bulletin of Zoology, 41: 279–295.
- Van Hoey G, Guilini K, Rabaut M, Vincx M & Degraer S (2008) Ecological implications of the presence of the tubebuilding polychaete *Lanice conchilega* on soft-bottom benthic ecosystems. Marine Biology, 154(6): 1009–1019.
- Verrill AE & Smith SI (1873) Report upon the invertebrate animals of Vineyard Sound and the adjacent waters, with an account of the physical characters of the region. Reports of the United States Commission of Fish and Fisheries, 1: 295–778.
- Volkenborn N, Robertson DM & Reise K (2009) Sediment destabilizing and stabilizing bio-engineers on tidal flats: cascading effects of experimental exclusion. Helgoland Marine Research, 63(1): 27–35.
- Vorberg R (2000) Effects of shrimp fisheries on reefs of *Sabellaria spinulosa* (Polychaeta). ICES Journal of Marine Science, 57: 1416–1420.
- Vorberg R (2005) Sabellaria reefs. In: Essink K et al. (eds.) Wadden Sea Quality Status Report 2004. Wadden Sea Ecosystem no. 19. Trilateral Monitoring and Assessment Group, CommonWadden Sea Secretariat, Wilhelmshaven, Germany.
- Webster HE (1879) The Annelida Chaetopoda of New Jersey. Annu Report New York State Museum of Natural History, 32: 101-128.
- Wilson RS, Hutchings PA & Glasby CJ (eds.) (2003) Polychaetes. An interactive identification guide. CD ROM. CSIRO Publishing, Melbourne.
- Zajac RN (1991) Population ecology of *Polydora ligni* (Polychaeta: Spionidae). I. Seasonal variation in population characteristics and reproductive activity. Marine Ecology Progress Series, 77(2): 197–206.
- Zajac RN & Whitlatch RB (1985) A hierarchical approach to modelling soft-bottom successional dynamics. In: Gibbs PE (ed.) Proceedings of the 19th European Marine Biology Symposium, Plymouth, Devon, UK, 16–21 September 1984: 265–276.

SUPPLEMENTARY MATERIAL

Online resource 1. Reference specimens deposited at the Museum and Art Gallery	of the Northern Territory (NTM), Darwin,
--	--

Registration No.	Family	Genus	Species	Author and date
NTM W25328	Polynoidae	Lepidonotus	cf. squamatus ¹	(Linnaeus, 1758)
NTM W25329	Polynoidae	Parahalosydnopsis	tubicola	Pettibone, 1977
NTM W25330	Nereididae	Perinereis	maindroni	Fauvel, 1943
NTM W25331	Pilargidae	Cabira	sp. 1	
NTM W25332	Spionidae	Polydora	cavitensis	Pillai, 1965
NTM W25333	Glyceridae	Glycera	nicobarica	Grube, 1868
NTM W25334	Spionidae	Polydora	cavitensis	Pillai, 1965
NTM W25335	Nereididae	Nicon	sp. 1	
NTM W25336	Nereididae	Neanthes	willeyi	(Day, 1934)
NTM W25337	Spionidae	Polydora	cavitensis	Pillai, 1965
NTM W25338	Nereididae	Perinereis	singaporiensis	(Grube, 1878)
NTM W25339	Nereididae	Perinereis	maindroni	Fauvel, 1943
NTM W25340	Nereididae	Leonnates	crinitus	Hutchings & Reid, 1991
NTM W25341	Nereididae	Perinereis	maindroni	Fauvel, 1943
NTM W25342	Spionidae	Polydora	cavitensis	Pillai, 1965
NTM W25343	Terebellidae	Loimia	verrucosa	Caullery, 1944
NTM W25344	Terebellidae	Loimia	verrucosa	Caullery, 1944
NTM W25345	Terebellidae	Loimia	verrucosa	Caullery, 1944
NTM W25346	Terebellidae	Loimia	verrucosa	Caullery, 1944
NTM W25347	Phyllodocidae	Eulalia	sp. 1	
NTM W25348	Nereididae	Composetia	burmensis ²	(Monro, 1937)
NTM W25349	Nereididae	Laevispinereis	sp. 1	
NTM W25375	Nereididae	Perinereis	maindroni	Fauvel, 1943
NTM W25376	Terebellidae	Loimia	verrucosa	Caullery, 1944
NTM W25377	Nereididae	Leonnates	crinitus	Hutchings & Reid, 1991
NTM W25378	Glyceridae	Glycera	nicobarica	Grube, 1868
NTM W25379	Polynoidae	Lepidonotus	sp. 2	
NTM W25380	Spionidae	Polydora	cavitensis	Pillai, 1965
NTM W25381	Polynoidae	Lepidonotus	cf. squamatus ¹	(Linnaeus, 1758)
NTM W25382	Pilargidae	Cabira	sp. 1	
NTM W25383	Pilargidae	Sigambra	sp. 1	
NTM W25384	Polynoidae	Parahalosydnopsis	tubicola	Pettibone, 1977

¹Reported as *Lepidonotus* sp. 3 in this study.

²Reported as Ceratonereis (Composetia) burmensis in this study.

Online resource 2. *Sabellaria* sp. 1 tubes' density per site (tubes m^{-2}) (December 2010). At each site, 1–2 photos of polychaetes clumps containing 2–4 quadrats of 5×5cm were made; A–F = study sites.

Α	В	С	D	E	F
76,400	105,200	102,000	26,000	50,800	116,400
66,800	74,800	119,200	51,200	91,200	99,600
104,800	90,400	123,200	55,600	83,600	107,600
96,800	81,200	82,400	45,200	58,000	125,600
		90,400			127,200
		74,000			114,800
					131,600
					112,000

Polgar et al.: Polychaetes from a Sabellaria reef

A	В	С	D	Е	F
0.8	1.5	1.5	0.1	1.0	2.0
1.0	1.7	1.9	0.5	1.0	2.1
1.2	1.7	2.0	0.7	1.1	2.2
1.4	1.8	2.1	1.0	1.1	2.2
1.5	1.9	2.3	1.0	1.2	2.3
1.6	2.0	2.3	1.0	1.2	2.3
1.6	2.0	2.4	1.1	1.2	2.3
1.7	2.0	2.5	1.2	1.3	2.3
1.8	2.1	2.6	1.3	1.3	2.4
1.8	2.2	2.8	1.3	1.3	2.4
1.9	2.3	2.9	1.4	1.3	2.5
1.9	2.3	2.9	1.4	1.4	2.5
1.9	2.3	3.1	1.4	1.5	2.5
2.0	2.4	3.1	1.6	1.5	2.5
2.0	2.4	3.2	1.6	1.5	2.6
2.2	2.5	3.4	1.7	1.6	2.7
2.2	2.6	3.4	1.8	1.6	2.7
2.2	2.7	3.4	1.9	1.6	2.8
2.2	2.7	3.4	2.1	1.7	2.8
2.3	2.7	3.5	2.1	1.8	2.8
2.4	2.8	3.5	2.1	1.9	2.8
2.4	2.8	3.7	2.2	1.9	2.8
2.4	2.8	3.7	2.2	2.1	2.9
2.4	2.8	3.8	2.2	2.3	3.1
2.4	2.8	4.0	2.4	2.4	3.3
2.5	2.9	4.1	2.5	2.5	3.3
2.6	3.0	4.1	2.9	2.6	3.4
2.6	3.0	4.2	3.2	2.9	3.5
2.9	3.1	4.3	3.2	2.9	3.7
2.9	3.3	4.5	3.4	3.2	4.3

Online resource 3. Tubes' diameter of *Sabellaria* sp. 1 per site (mm) (December 2010). Clusters of 30 adjacent tubes were measured at each site; A-F = study sites.

• •

Online resource 4. Height (cm) of polychaete clumps above the ground level in August 2012 (a) (data not available for sites D and E); and November 2012 (b). In December 2010, heights of clumps were 20–50 cm (Ribero & Polgar, 2012); in April 2013, the reef disappeared: the patch of coarser sediments colonised by terebellids was at the ground level; ordinals in the first column = replicates; SD = standard deviation.

a	Α	В	С	D	Ε	F
1	4.3	8.6	14.1			18.9
2	3.7	7.7	12.3			15.7
3	3.2	7.1	7.8			12.2
4			14.4			
mean	3.7	7.8	12.2			15.6
SD	0.6	0.8	3.0			3.4
b	A	В	С	D	E	F
1	12.0	13.0	10.0	12.0	6.0	19.5
2	10.5	19.0	11.5	22.0	8.0	22.0
3	10.0	15.0	13.0	16.0	10.5	13.5
4	9.5	17.5	9.5	18.0	10.0	23.5
5	11.0	19.0	13.0	11.0	8.5	5.5
6	10.5	20.5	10.0	19.0	9.0	12.0
7	13.0	23.0	12.0	8.0	17.0	26.0
8	12.0	18.0	8.5	16.0	20.0	24.0
9	14.0		14.0	15.0	10.0	21.0
10	8.0		19.0	17.0	21.0	22.0
mean	11.1	18.1	12.1	15.4	12.0	18.9
SD	1.8	3.1	3.0	4.1	5.3	6.5